- 16 -



## **SCHEDULE 2**

Part A: Map of the External Boundaries of the Determination Area

- 17 -

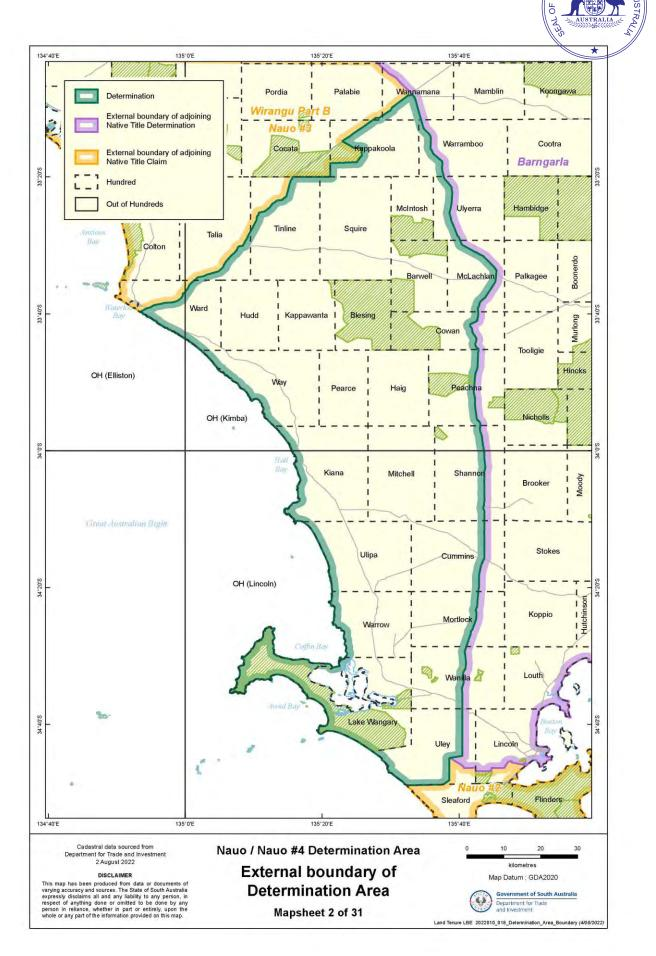




- 18 -

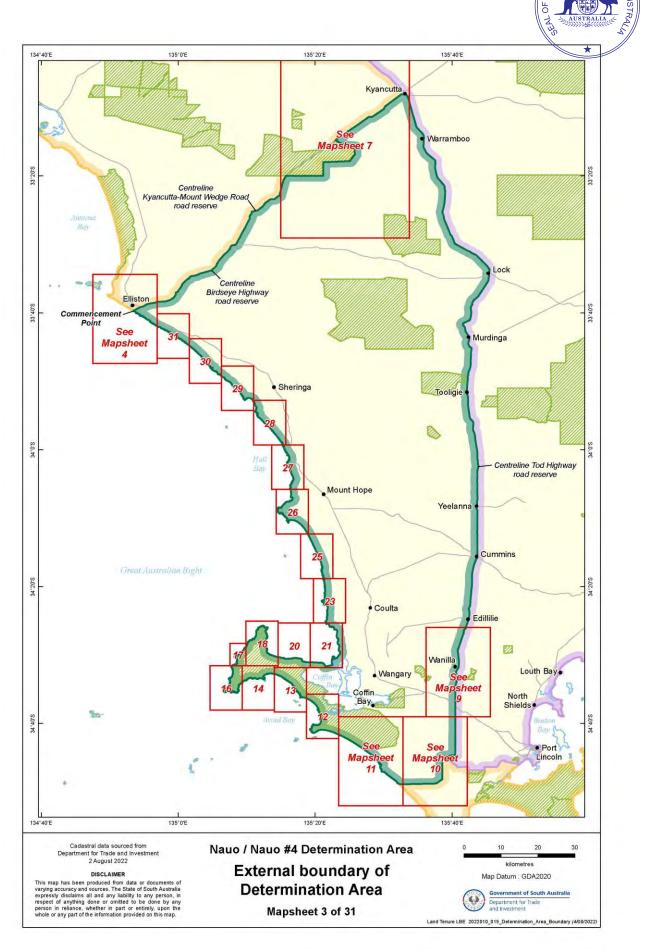
FEDERAL COUP

4



NNTR attachment: SCD2023/003 Schedule 2 – Part A: Map of the External Boundaries of the Determination Area Page 4 of 32, A4, 15/05/2023

- 19 -



NNTR attachment: SCD2023/003 Schedule 2 – Part A: Map of the External Boundaries of the Determination Area Page 5 of 32, A4, 15/05/2023

134°50'E

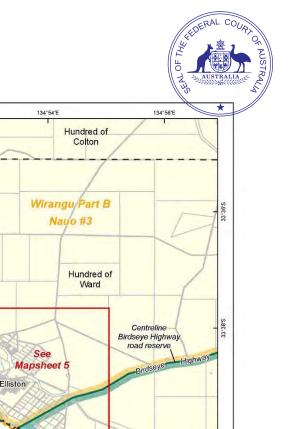
134°48'E

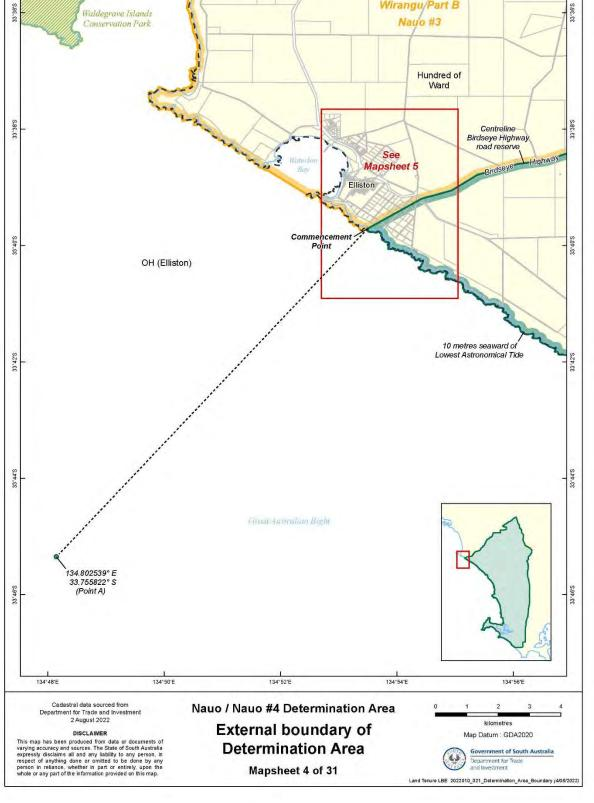
- 20 -

134°52'E

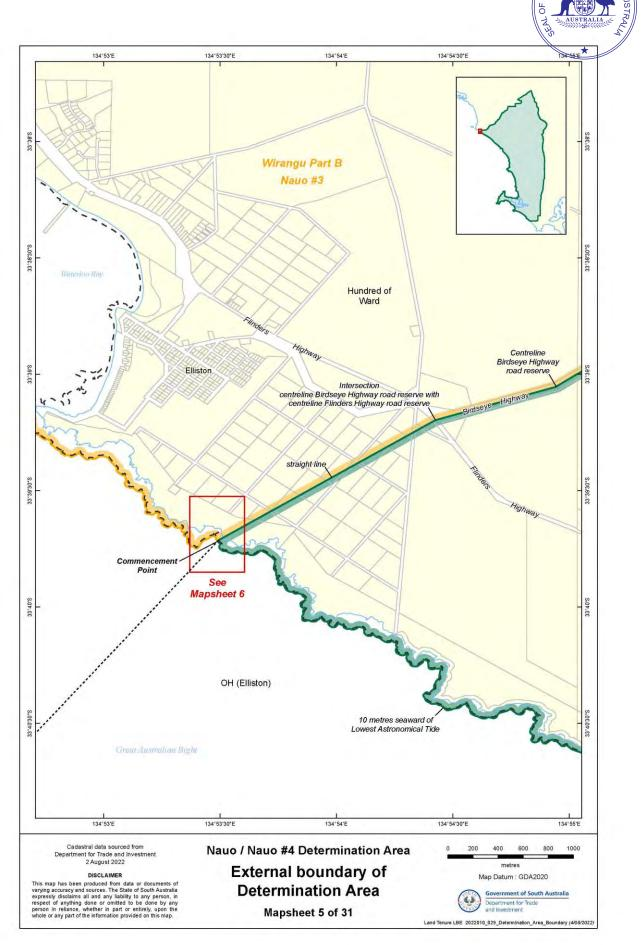
Lake Newland

onservation Park



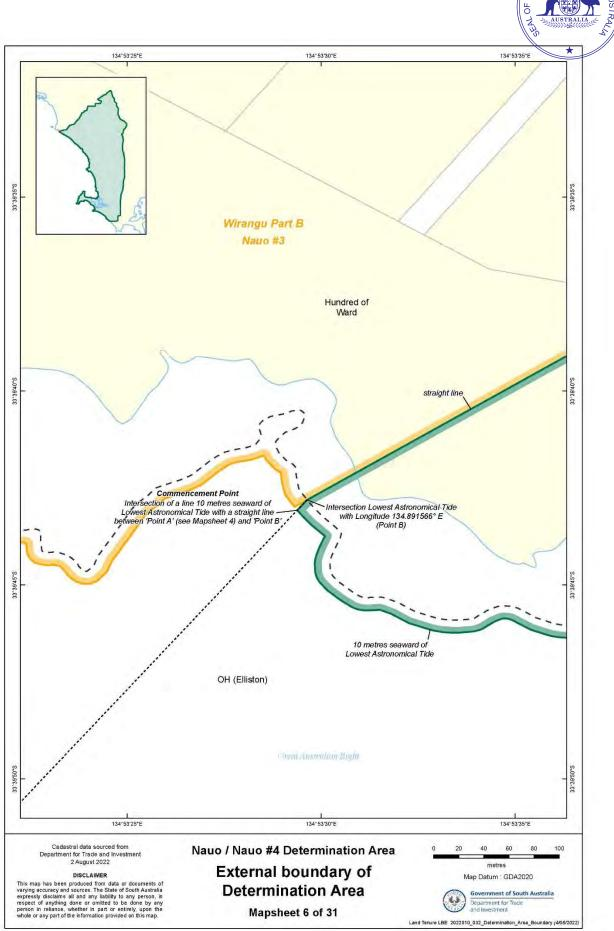


- 21 -

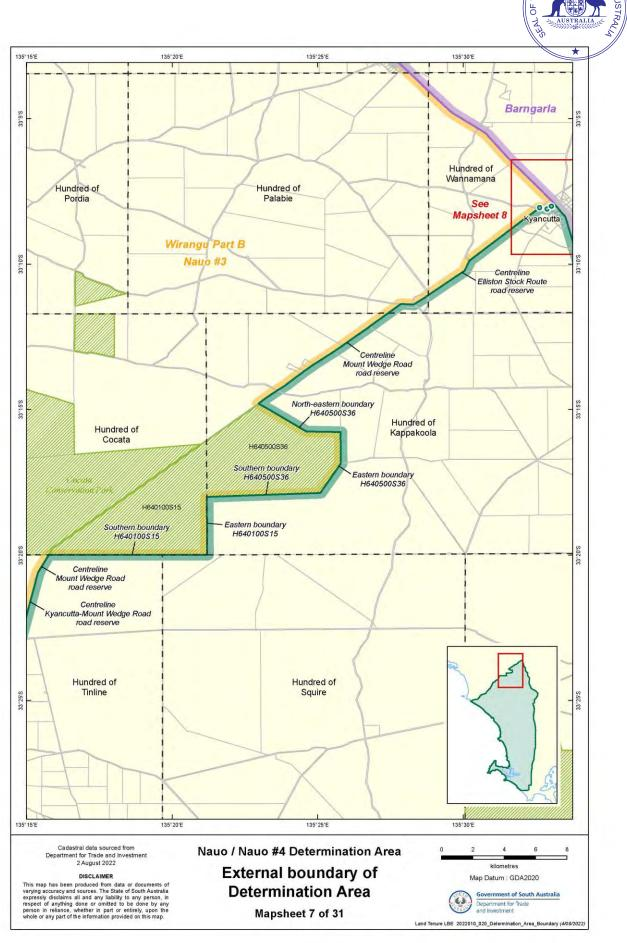


NNTR attachment: SCD2023/003 Schedule 2 – Part A: Map of the External Boundaries of the Determination Area Page 7 of 32, A4, 15/05/2023

- 22 -

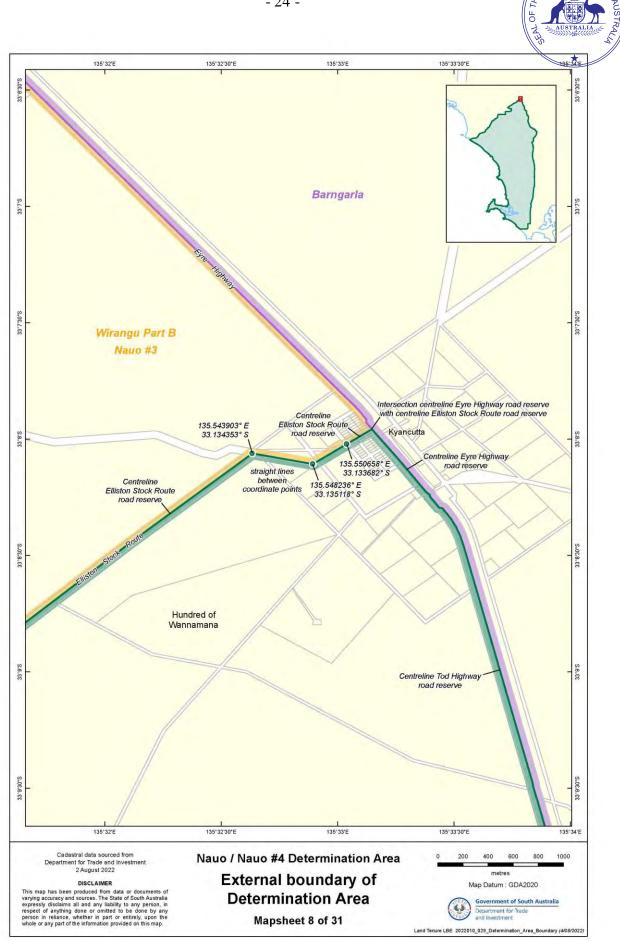


- 23 -



NNTR attachment: SCD2023/003 Schedule 2 - Part A: Map of the External Boundaries of the Determination Area Page 9 of 32, A4, 15/05/2023

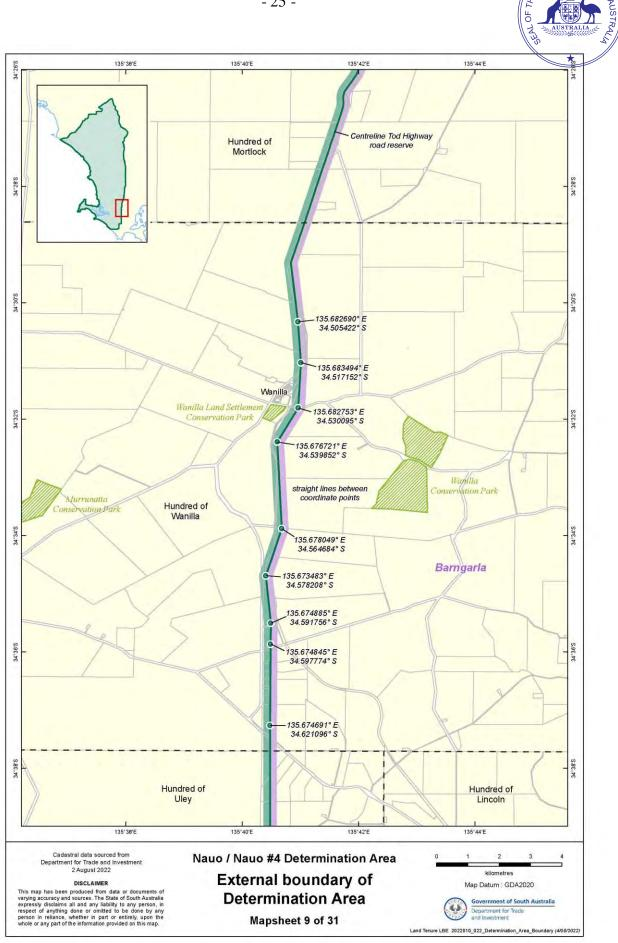
- 24 -



- 25 -

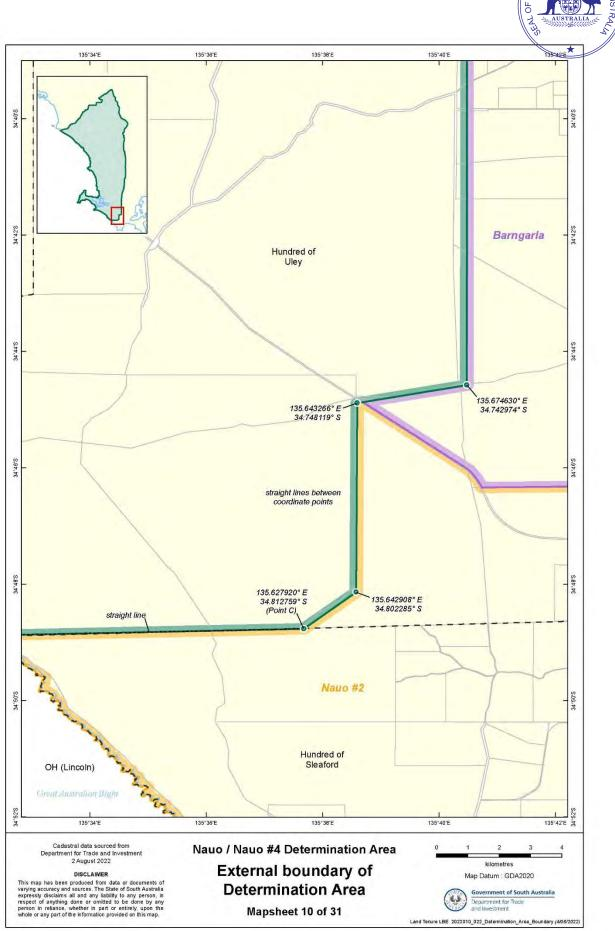
FEDERAL COUR

0



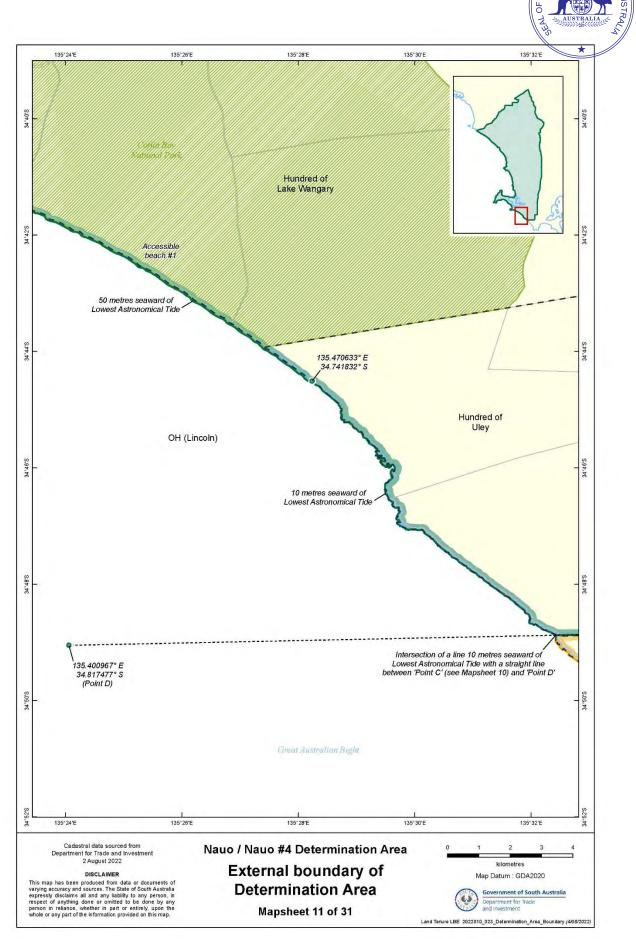
NNTR attachment: SCD2023/003 Schedule 2 – Part A: Map of the External Boundaries of the Determination Area Page 11 of 32, A4, 15/05/2023

- 26 -



NNTR attachment: SCD2023/003 Schedule 2 – Part A: Map of the External Boundaries of the Determination Area Page 12 of 32, A4, 15/05/2023

- 27 -



NNTR attachment: SCD2023/003 Schedule 2 - Part A: Map of the External Boundaries of the Determination Area Page 13 of 32, A4, 15/05/2023

34°36'S

34°37'S

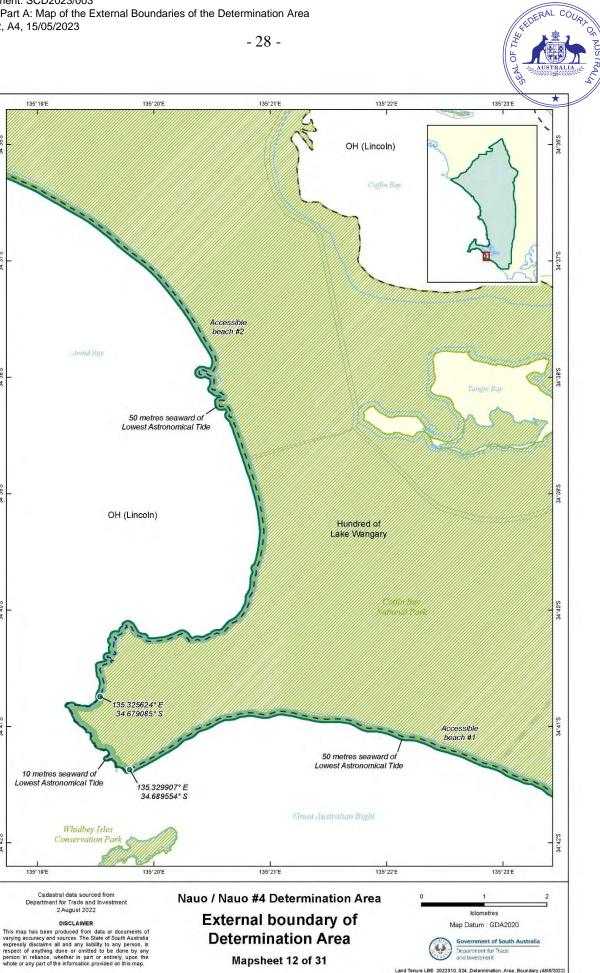
34°38'S

34°39'S

34°40'S

34°41'S

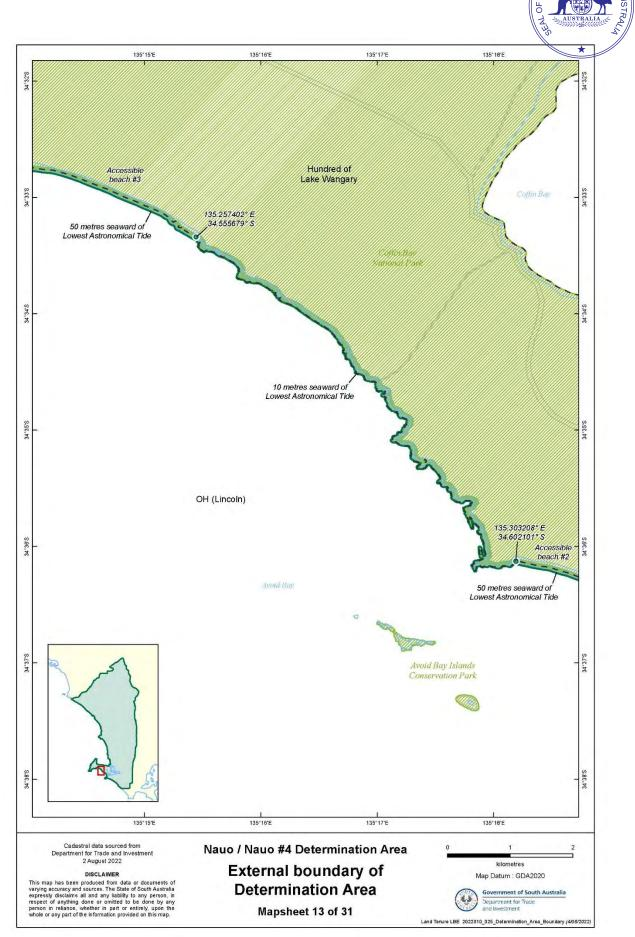
34°42'S



Land Tenure LBE 2022010\_024\_Determination\_Area\_Boundary (4/08/2022

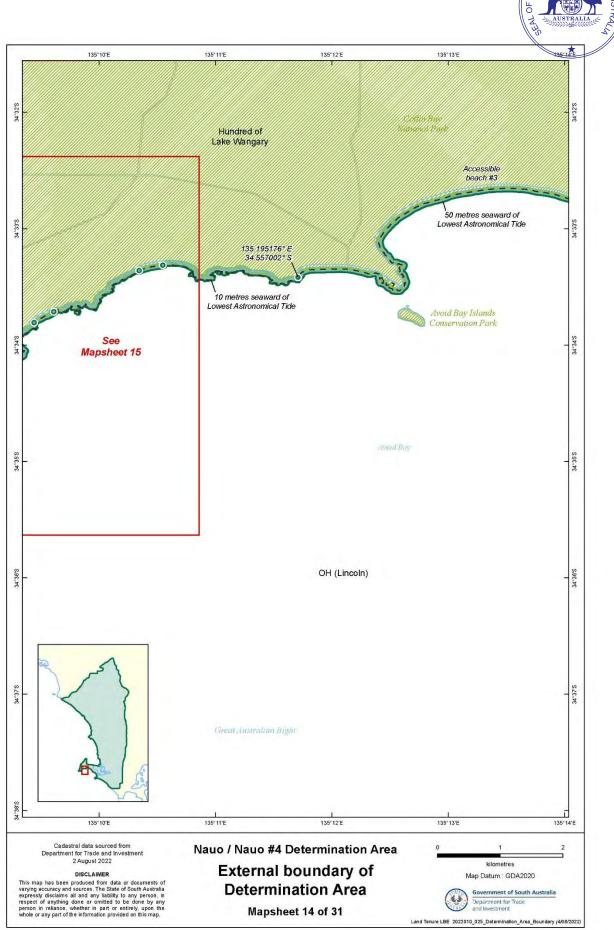
NNTR attachment: SCD2023/003 Schedule 2 – Part A: Map of the External Boundaries of the Determination Area Page 14 of 32, A4, 15/05/2023

- 29 -



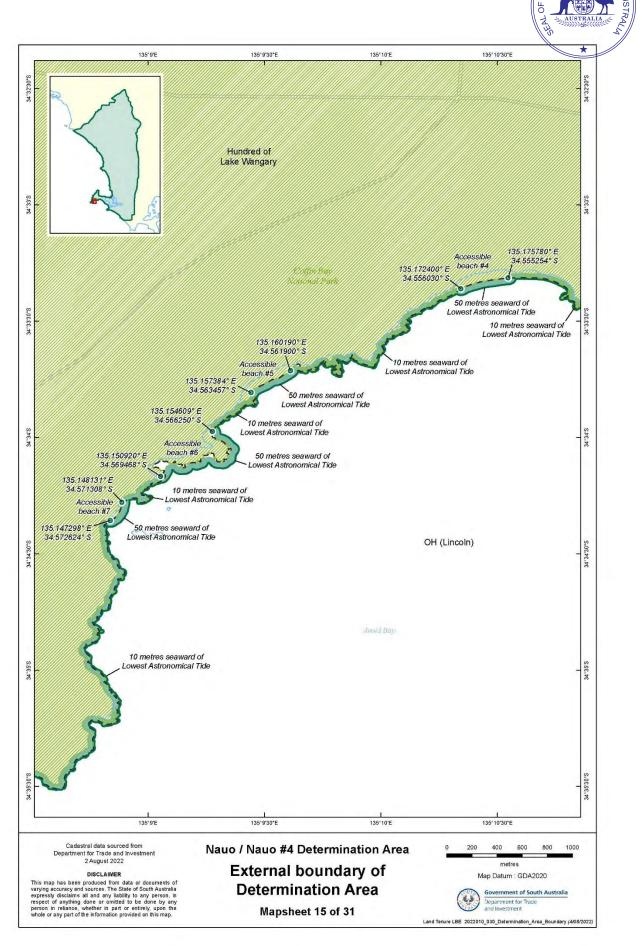
NNTR attachment: SCD2023/003 Schedule 2 – Part A: Map of the External Boundaries of the Determination Area Page 15 of 32, A4, 15/05/2023

- 30 -



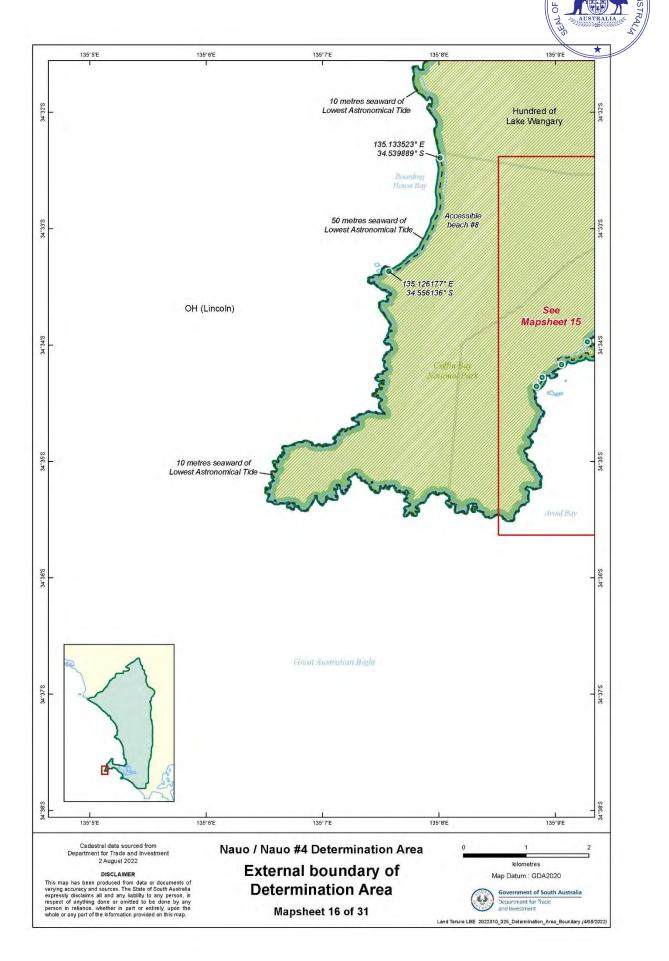
NNTR attachment: SCD2023/003 Schedule 2 – Part A: Map of the External Boundaries of the Determination Area Page 16 of 32, A4, 15/05/2023

- 31 -



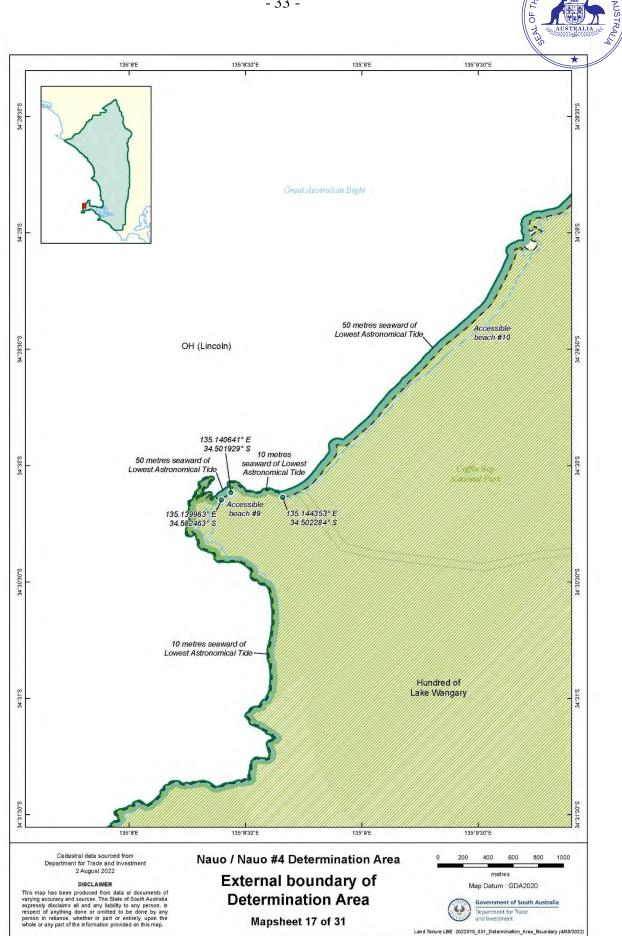
NNTR attachment: SCD2023/003 Schedule 2 – Part A: Map of the External Boundaries of the Determination Area Page 17 of 32, A4, 15/05/2023

- 32 -

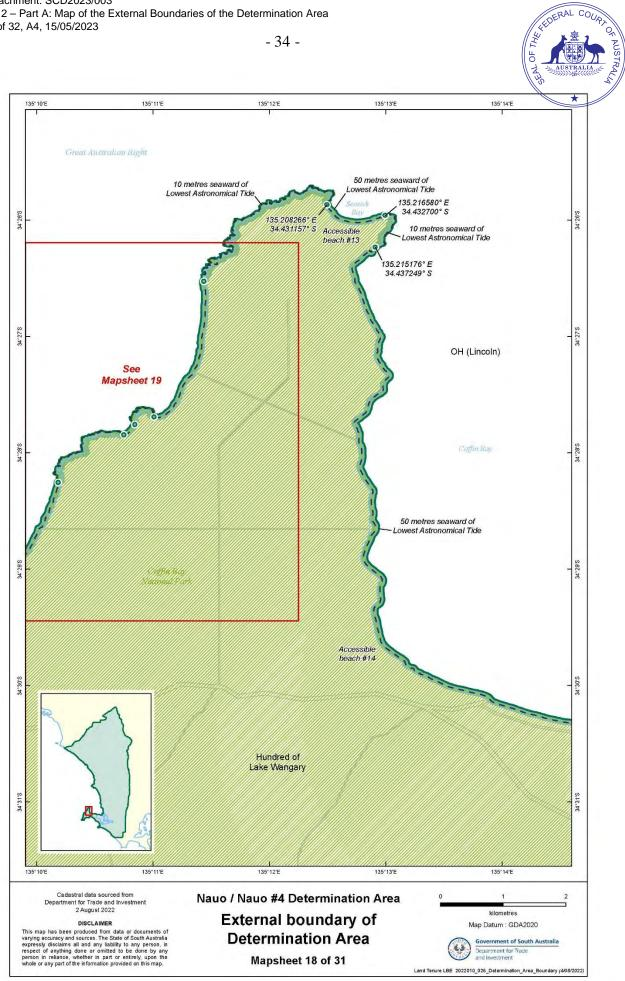


NNTR attachment: SCD2023/003 Schedule 2 - Part A: Map of the External Boundaries of the Determination Area Page 18 of 32, A4, 15/05/2023

- 33 -

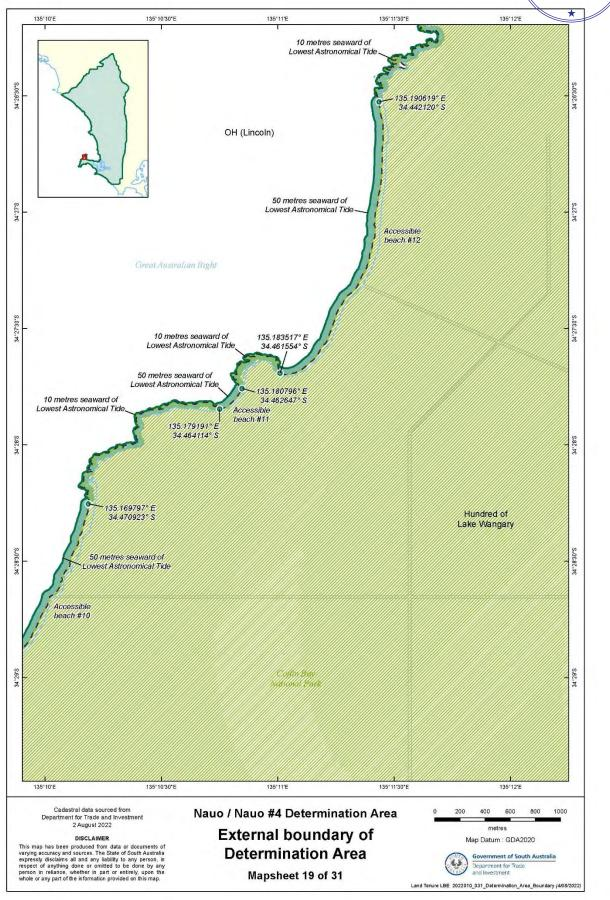


NNTR attachment: SCD2023/003 Schedule 2 - Part A: Map of the External Boundaries of the Determination Area Page 19 of 32, A4, 15/05/2023

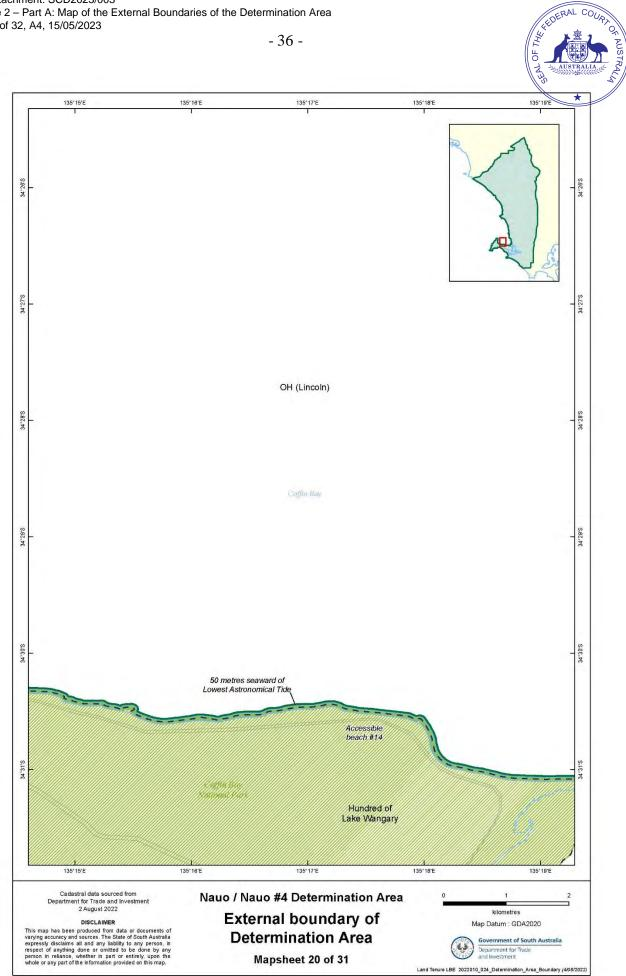


- 35 -

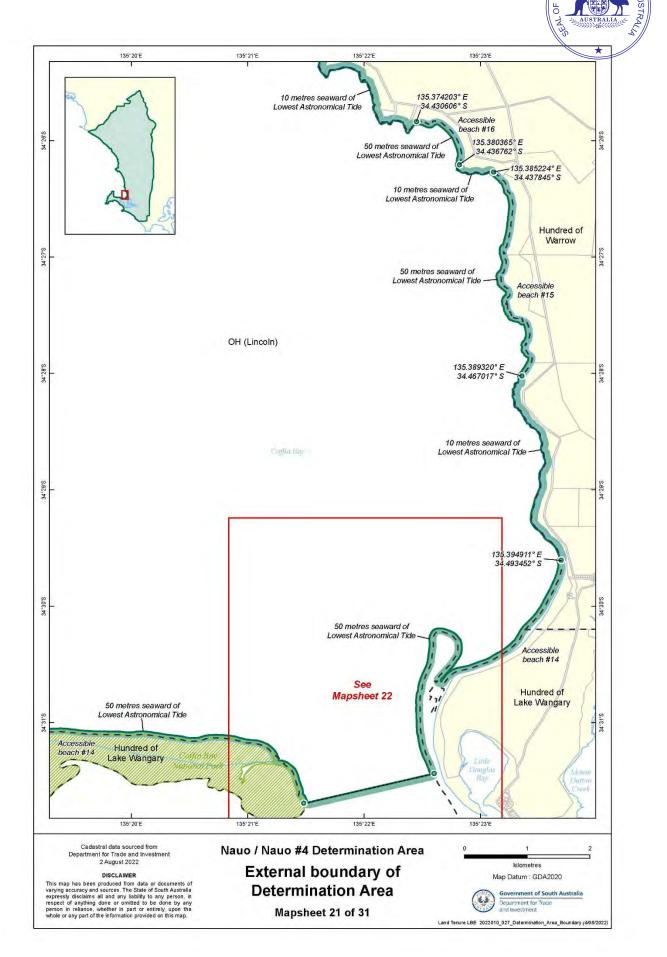


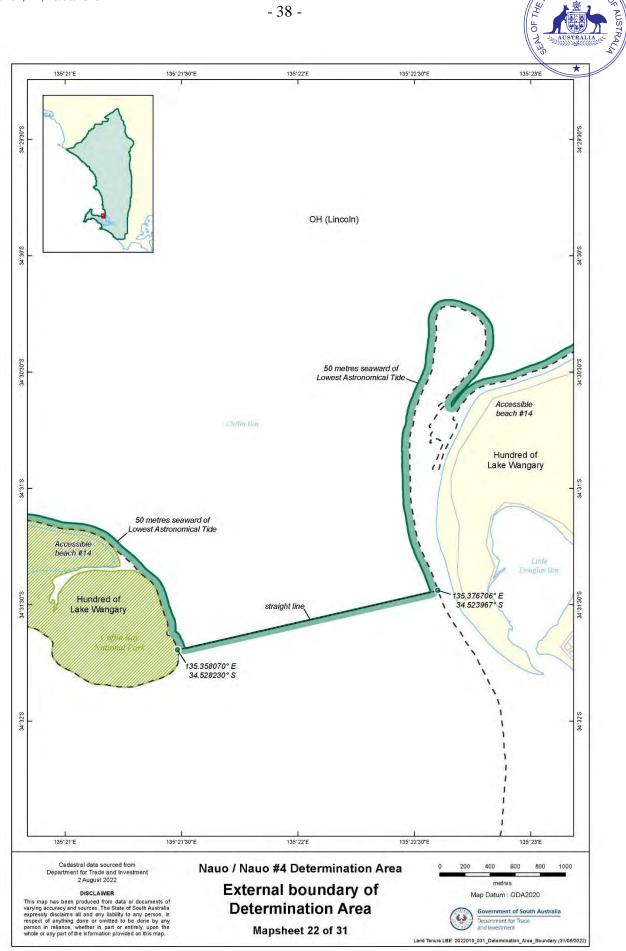


NNTR attachment: SCD2023/003 Schedule 2 - Part A: Map of the External Boundaries of the Determination Area Page 21 of 32, A4, 15/05/2023



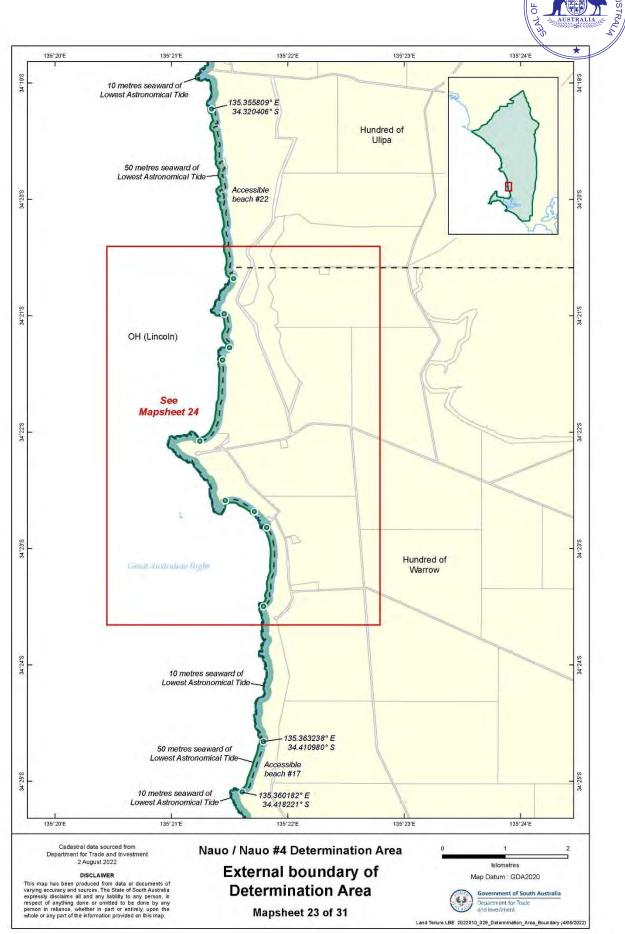
- 37 -





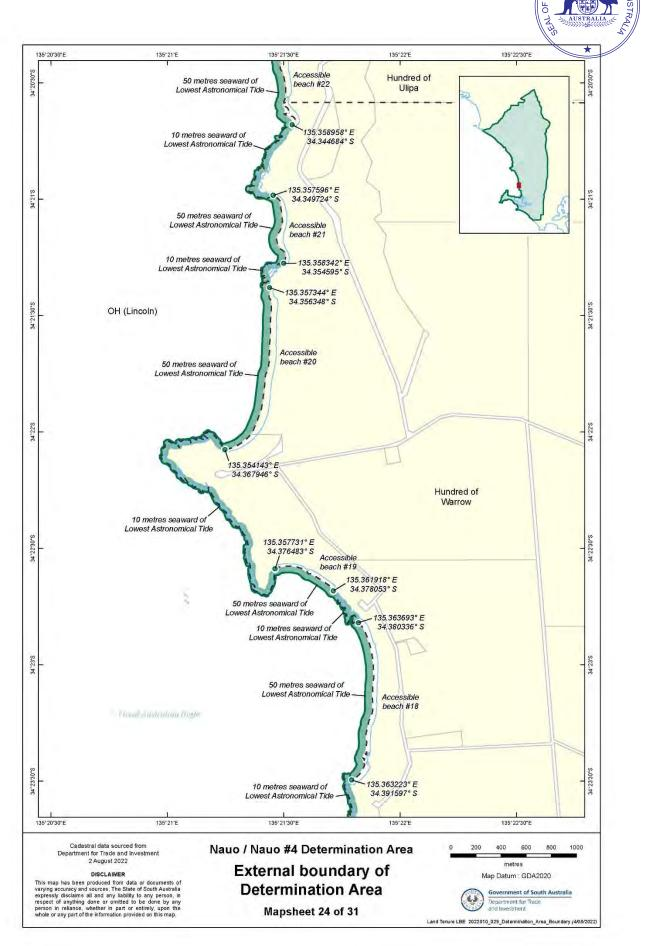
NNTR attachment: SCD2023/003 Schedule 2 – Part A: Map of the External Boundaries of the Determination Area Page 24 of 32, A4, 15/05/2023

- 39 -



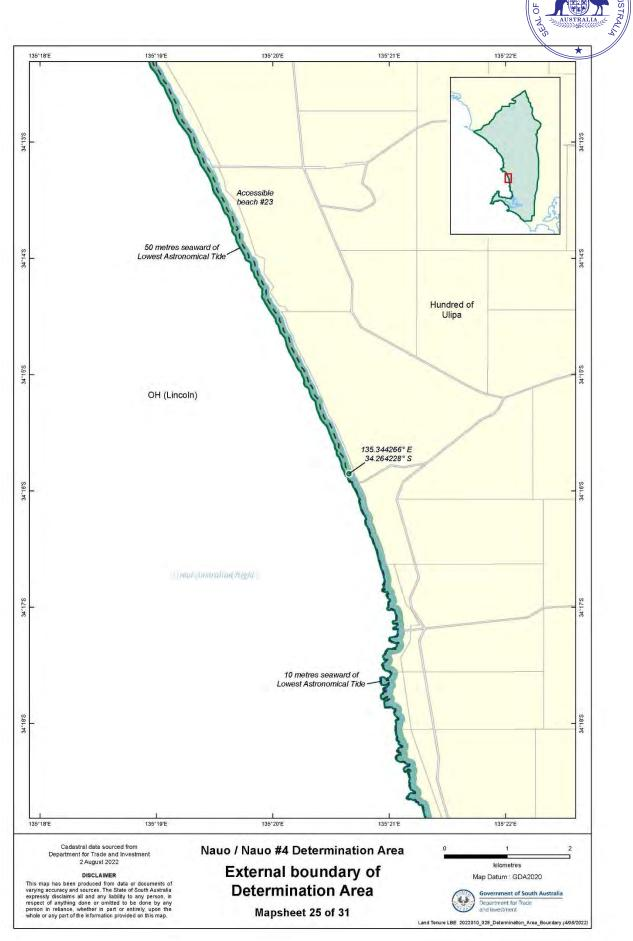
NNTR attachment: SCD2023/003 Schedule 2 – Part A: Map of the External Boundaries of the Determination Area Page 25 of 32, A4, 15/05/2023

- 40 -



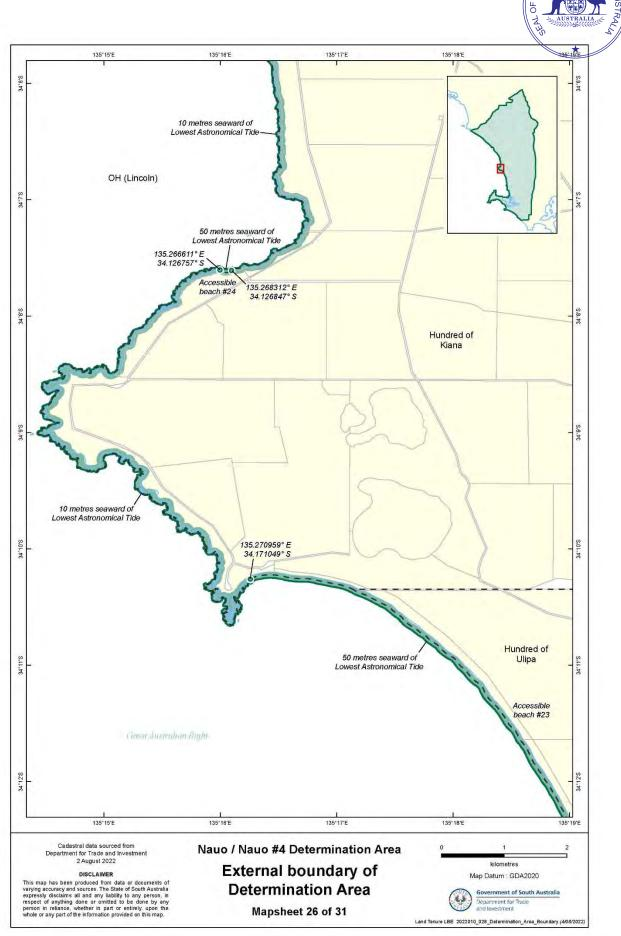
NNTR attachment: SCD2023/003 Schedule 2 – Part A: Map of the External Boundaries of the Determination Area Page 26 of 32, A4, 15/05/2023

- 41 -



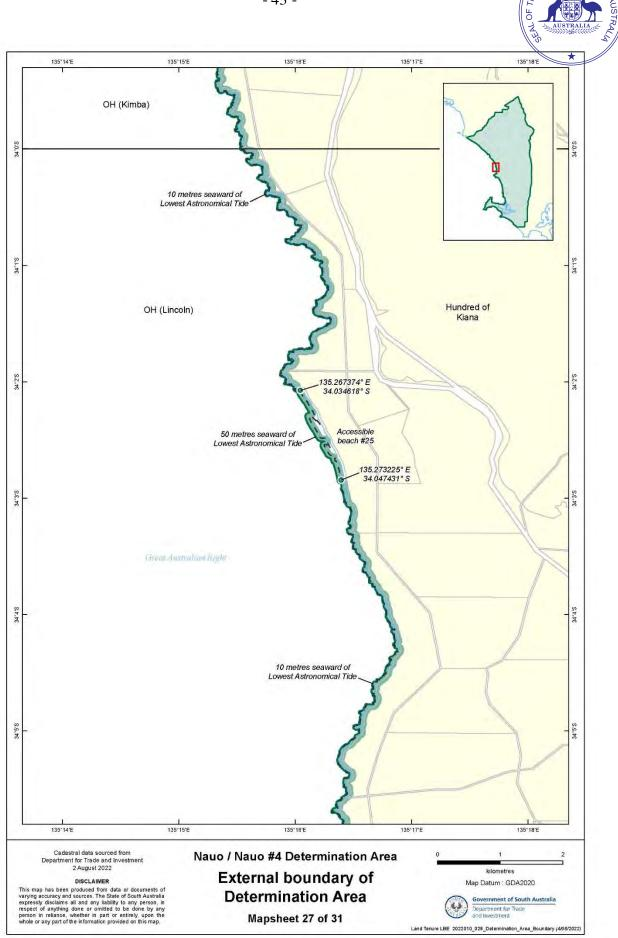
NNTR attachment: SCD2023/003 Schedule 2 – Part A: Map of the External Boundaries of the Determination Area Page 27 of 32, A4, 15/05/2023

- 42 -

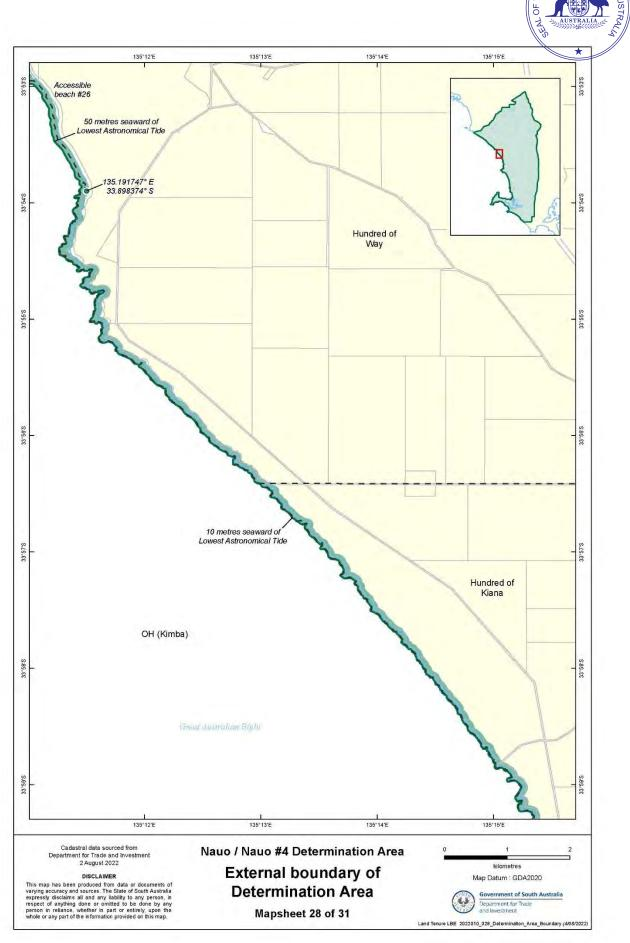


NNTR attachment: SCD2023/003 Schedule 2 – Part A: Map of the External Boundaries of the Determination Area Page 28 of 32, A4, 15/05/2023

- 43 -

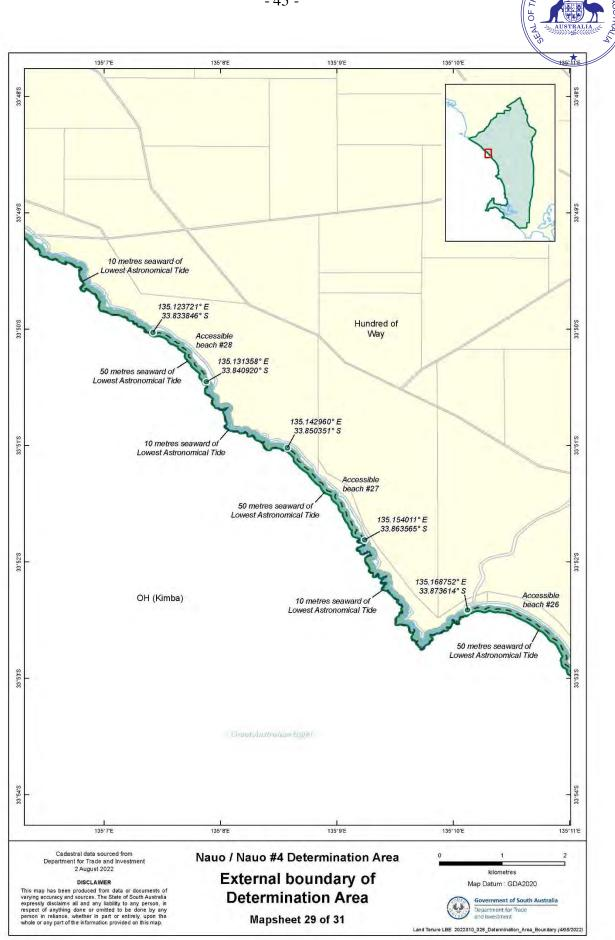


- 44 -

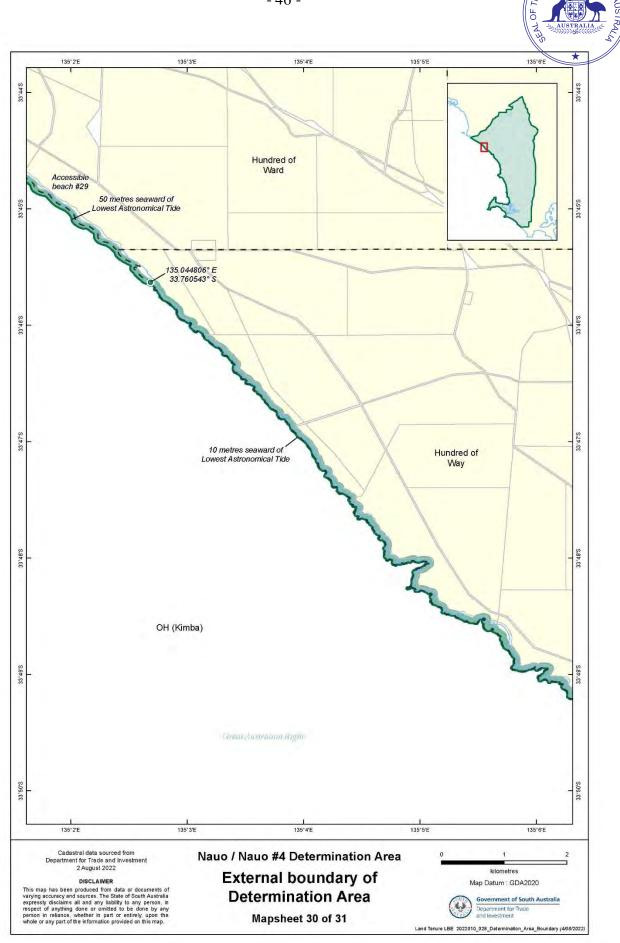


NNTR attachment: SCD2023/003 Schedule 2 - Part A: Map of the External Boundaries of the Determination Area Page 30 of 32, A4, 15/05/2023

- 45 -



- 46 -



- 47 -

